RESEARCH ARTICLE



Back and forth: day-night alternation between cover types reveals complementary use of habitats in a large herbivore

Johannes De Groeve · Nico Van de Weghe · Nathan Ranc · Nicolas Morellet · Nadège C. Bonnot · Benedikt Gehr · Marco Heurich · A. J. Mark Hewison · Max Kröschel · John D. C. Linnell · Atle Mysterud · Robin Sandfort · Francesca Cagnacci

Received: 14 April 2022 / Accepted: 9 January 2023 / Published online: 10 February 2023 © The Author(s) 2023

Abstract

Context The Complementary Habitat Hypothesis posits that animals access resources for different needs by moving between complementary habitats that can be seen as 'resource composites'. These movements can occur over a range of temporal scales, from diurnal to seasonal, in response to multiple drivers such as access to food, weather constraints, risk avoidance and human disturbance. Within this

framework, we hypothesised that large herbivores cope with human-altered landscapes through the alternate use of complementary habitats at both daily and seasonal scales.

Objectives We tested the Complementary Habitat Hypothesis in European roe deer (*Capreolus capreolus*) by classifying 3900 habitat-annotated movement trajectories of 154 GPS-monitored individuals across contrasting landscapes.

Supplementary Information The online version contains supplementary material available at https://doi.org/10.1007/s10980-023-01594-1.

J. De Groeve (⋈) · N. Van de Weghe Department of Geography, Ghent University, Krijgslaan 281, 9000 Ghent, Belgium

J. De Groeve · N. Ranc · F. Cagnacci Research and Innovation Centre Fondazione Edmund Mach, Via E. Mach 1, San Michele all' Adige, 38010 Trentino, Italy

J. De Groeve

Institute for Biodiversity and Ecosystem Dynamics, University of Amsterdam, 1090 GE Amsterdam, The Netherlands

N. Ranc

Department of Organismic and Evolutionary Biology, Harvard University, 26 Oxford Street, Cambridge, MA 02138, USA

N. Ranc · N. Morellet · A. J. M. Hewison Université de Toulouse, INRAE, CEFS, F-31326 Castanet-Tolosan, France N. Ranc · N. Morellet · A. J. M. Hewison LTSER ZA PYRénées GARonne, F-31320 Auzeville-Tolosane, France

N. C. Bonnot

INRAE, EFNO, F-45290 Nogent-sur-Vernisson, France

B. Gehr

Department of Evolutionary Biology and Environmental Studies, University of Zurich, Winterthurerstrasse 190, CH-8057 Zurich, Switzerland

B. Gehr

Wildtier Schweiz, Winterthurerstrasse 92, CH-8006 Zurich, Switzerland

M. Heurich

Department of Visitor Management and National Park Monitoring, Bavarian Forest National Park, Freyunger Str. 2, D-94481 Grafenau, Germany



Methods We considered day-night alternation between open food-rich and closed refuge habitats as a measure of complementary habitat use. We first identified day-night alternation using the Individual Movement - Sequence Analysis Method, then we modelled the proportion of day-night alternation over the year in relation to population and individual characteristics.

Results We found that day-night alternation is a widespread behaviour in roe deer, even across markedly different landscapes. Day-night alternation followed seasonal trends in all populations, partly linked to vegetation phenology. Within populations, seasonal patterns of open/closed habitat alternation differed between male and female adults, but not in juveniles. Conclusion Our results support the Complementary Habitat Hypothesis by showing that roe deer

M. Heurich

Chair of Wildlife Ecology and Wildlife Management, Faculty of Environment and Natural Resources, University of Freiburg, Tennenbacher Straße 4, D-79106 Freiburg, Germany

M. Heurich

Institute for Forest and Wildlife Management, Inland Norway University of Applied Science, Campus Evenstad, NO-2480 Koppang, Norway

M. Kröschel

Wildlife Institute, Forest Research Institute of Baden-Württemberg, Wonnhaldestraße 4, D-79100 Freiburg, Germany

J. D. C. Linnell

Norwegian Institute for Nature Research, Vormstuguveien 40, NO-2624 Lillehammer, Norway

J. D. C. Linnell

Department of Forestry and Wildlife Management, Inland Norway University of Applied Sciences, Anne Evenstads vei 80, NO-2480 Koppang, Norway

A. Mysterud

Centre for Ecological and Evolutionary Synthesis, Department of Biosciences, University of Oslo, P.O. Box 1066, Blindern, NO-0316 Oslo, Norway

R. Sandfort

Institute of Wildlife Biology and Game Management, University of Natural Resources and Life Sciences, Gregor-Mendel-Str. 33, 1180 Vienna, Austria

F. Cagnacci

NBFC, National Biodiversity Future Center, 90133 Palermo, Italy



adjust their access to the varied resources available in complex landscapes by including different habitats within their home range, and sequentially alternating between them in response to seasonal changes and individual life history.

Keywords Animal trajectories · Habitat use · IM-SAM · Resource composites · Roe deer · Sequential analysis methods · Spatio-temporal patterns · Vegetation green up

Introduction

Fitness is influenced by spatial and temporal heterogeneity in the distribution of multiple, often complementary, resources (Gaillard et al. 2010). A given habitat may not fulfil all the needs of an individual simultaneously, while the functional role of a habitat may fluctuate over time in relation to modifications in an individual's requirements, or in the value of the habitat per se (Peters et al. 2017; Couriot et al. 2018), for example, driven by vegetation phenology. In response, animals may adjust their behaviour through 'complementary habitat use', defined as the use of different habitats at different times by individuals during the course of their daily and seasonal activities (Complementary habitat hypothesis, CHH) (Dunning et al. 1992; Mandelik et al. 2012). For many ungulates, for example, accessibility to forage and protection from predation risk are two key resources that are selected (Hebblewhite and Merril 2009). Indeed, these two types of resource are both positively related to fitness, but are often spatially distinct (Benhaiem et al. 2008) and fluctuate seasonally, driving complementary use (sensu Mandelik et al. 2012) of 'open' vs. 'cover' habitats (Mysterud and Østbye 1999; Berryman and Hawkins 2006). For example, forest canopy can provide cover from adverse conditions (e.g., deep snow: Mysterud and Østbye 1995, Ewald et al. 2014, Ossi et al. 2015) and protection from predators or human disturbance (Bonnot et al. 2013), while the understorey provides seasonally rich foraging (i.e., during the vegetation green up and re-growth, Mancinelli et al. 2015). In contrast, open areas may be used by ungulates as a seasonal source of forage (Abbas et al. 2011), but mainly at night to avoid human disturbance (Godvik et al. 2009; Bonnot et al. 2013; Dupke et al. 2017; Salvatori et al. 2022), or to diminish the risk of ambush predation (Lone et al. 2014; Gehr et al. 2017). Hiding cover may also be seasonally available in open habitats, for example, in summer, when row crops are mature and provide concealing (Mysterud et al. 1997; Bjørneraas et al. 2011; Bonnot et al. 2013; Dupke et al. 2017).

In heterogeneous landscapes, open and closed habitats, hence, may represent composites of different resource types, and animals must alternate between them to satisfy their requirements (see Dunning et al. 1992). Large herbivores use these composites at different spatio-temporal scales, so that the open and closed habitats visited along the movement trajectories generate specific patterns of sequential habitat use (De Groeve et al. 2016). For example, at the daily scale, the day-night alternation between open and closed habitats may be linked to activity cycles e.g., foraging vs. resting and ruminating, or the forage acquisition-predation risk avoidance trade-off (Hebblewhite and Merril 2009). In turn, daily alternating use of open and closed habitats may vary in relation to seasonal changes in perceived risk (e.g., anthropogenic disturbance, hunting activity; Bonnot et al. 2013, Gehr et al. 2017, 2020), vegetation productivity (i.e., green up and senescence, or cultivation / harvesting; Peters et al. 2019), and physiological cycles (e.g., growth, reproduction, dispersal). The understanding of the complementary use of resource composites across spatio-temporal scales by ungulates could inform managers regarding the functional role of different habitat types in human-modified environments. In particular, the spatial association between open agricultural habitats and forest patches could support thriving populations of wild ungulates in matrix landscapes (Hewison et al. 2009; Linnell et al. 2020). These concepts are well-addressed within the Complementary Habitat Hypothesis framework (Dunning et al. 1992) and well established in ecological theory, but rarely tested for wild populations, especially vertebrates, as most studies concern insects (Mandelik et al. 2012).

Here, we considered the patterns of alternation between open and closed habitats in European roe deer (*Capreolus capreolus*) to test the Complementary Habitat Hypothesis in a highly managed large herbivore (Apollonio et al. 2010) that has successfully adapted to human-modified landscapes (Andersen et al. 1998), including open agricultural areas (Hewison et al. 2009). Roe deer is an ideal

model species to test the Complementary Habitat Hypothesis because it occupies a wide range of landscapes (i.e., different arrangements of complementary habitats, sensu Dunning et al. 1992), from completely forested areas to wide open agroecosystems, exhibiting marked behavioural and ecological plasticity (Hewison et al. 1998; Morellet et al. 2013). Moreover, roe deer are known to prefer ecotonal and forest habitats, complemented by the use of open habitats (meadows and crops), typically at night (Bonnot et al. 2013; Dupke et al. 2017), in relation to their bimodal crepuscular activity pattern (Pagon et al. 2013; Krop-Benesch et al. 2013; Bonnot et al. 2020). Finally, roe deer are characterized by sex-dependent space use patterns (Malagnino et al. 2021), especially in spring and summer, when adult males display territorial behaviour (Hewison et al. 1998), and females give birth and care for their young.

We applied the Individual Movement - Sequence Analysis Method (IM-SAM, De Groeve et al. 2020a) to six populations of European roe deer living in contrasting landscapes to evaluate how day-night alternation between closed and open habitats varied across the seasons and environmental contexts. We first hypothesized that day-night alternation between closed and open habitats would mirror the landscape composition (sensu Dunning et al. 1992; Table 1: Landscape Composition and Structure Hypothesis, LCSH, H1). In particular, we expected that day-night alternation would occur mainly in heterogeneous landscapes (Table 1: H1, P1). Second, we hypothesized that day-night alternation would also vary seasonally, in relation to the phenology of vegetation (Pettorelli et al. 2006), according to the Complementary Habitat Hypothesis (Mandelik et al. 2012). Specifically, we predicted frequent alternation during vegetation green-up to maximize access to high quality food in rich-open habitats, but less alternation in winter, when meadows and crops provide less food resources and are more exposed to extreme weather conditions (e.g., snow cover, wind exposure; Table 1: CHH, H2, P2.1). Also, we hypothesized that daynight alternation between open and closed habitats would vary over seasons according to key life history events that are linked to sex and age, such as births, or the rut (Table 1: H2, P2.2; Andersen et al. 2000, Bongi et al. 2008). In particular, we predicted that the day-night alternation of females and males should differ the most during the spring-summer season,



 Table 1
 Summary of hypotheses and analyses (see footnote for abbreviations)

Table 1 Summary of hypomeses and analyses (see 100more 10f address)	Somote for addreviations)		
Hypotheses	Predictions	Analysis	Input data
H1: Landscape Composition and Structure Hypothesis (LCSH) "Proportion of alternation between closed and open habitats in roe deer populations depends on the proportion and spatial structure of these habitats in the landscape"	P1 Day-night alternation mainly occurs in heterogeneous landscapes	1. Exploration with mosaic plot 2. GLM—Habitat composition (proportion data; beta distribution); Kruskal Wallis non-parametric comparison M_P: p(closed) ~ pop 3. GLM – Habitat structure (continuous skewed data; gamma distribution); Kruskal Wallis non-parametric comparison M_ED: edge_density ~ pop A. GAMMs – Alternation (0/1) (see below) M!: a ~ s(bw * pop) + pop + 1 lind	Habitat use sequences, classified according to the following patterns: Homogeneous open (o) Homogeneous closed (c) Random (u) Alternation (a)
H2: Complementary Habitats Hypothesis (CHH) "Roe deer alternation between habitats varies seasonally, in relation to environmental and roe deer intrinsic cycles"	P2.1. Within a given landscape, alternation between habitats varies seasonally following the phenology of the vegetation, with more day-night alternation during the vegetation green-up in spring	1. GAMMs – Alternation (0/1) M1: a ~ s(bw * pop) + pop + llind 2. ANODEV NDVI ANODEV = $1 - \frac{L(M_{NDVI}) - L(M_{FULL})}{L(M_{NULL}) - L(M_{FULL})}$ Where: M_{FULL} : a ~ bw * pop + llind M_{NULL} : a ~ llind + pop M_{NULL} : a ~ s(NDVI * pop) + pop + llind	Binomial variable based on the habitat use sequences, defined as follows: c, o, u=0 a=1
	P2.2 Day-night alternation between habitats varies seasonally in relation to intrinsic cycles linked to life-history	GAMMs – Alternation (0/1) M2: a ~ s(bw * age:sex) + age*sex + 1lind	

a = daily habitat alternation (0/1); pop = population; Ilind = individual identity as a random effect on intercept; s(bw) = cyclic spline smooth of the biweek; s(NDVI) = cubic spline smooth of the Normalized Difference Vegetation Index; age = fawns & yearlings (<2 yrs); adults (>2 yrs); sex = male or female; L = log Likelihood; GAMM; ANODEV



when adult females should alternate less due to the constraints of provisioning for their young (Andersen et al. 2000), while adult males should alternate more to patrol and defend their mating territory, especially during rut (Johansson 1996). Therefore, we expected these sex-specific seasonal patterns to be more evident in adults than juveniles linked to reproductive status and behaviour (Sempéré et al. 1998).

Materials and methods

The habitat use sequences were obtained from roe deer movement trajectories of the Eurodeer database (Urbano and Cagnacci, 2021), as processed in De Groeve et al. (2020a, b), with some simplifications (see below). In the Eurodeer database, roe deer trajectories obtained from GPS collars deployed across European populations are stored and curated together with individual-based information obtained during capture (Urbano and Cagnacci, 2021). In particular, individuals sexed and aged at capture as juveniles (<1 year old) are considered to become yearlings from 1st April (just before the birth period of roe deer over most of its range) of the year of first monitoring and for the subsequent 12 months. All other individuals are considered adults.

IM-SAM roe deer habitat use sequences and classification as open/closed day-night alternation

To prepare the obtained habitat use sequences, De Groeve et al. (2020a) regularized the roe deer GPS trajectories using a fixed four-hour relocation interval (0, 4, 8, 12, 16 and 20 h) and segmented them into 16-day periods (i.e., referred to as "biweekly" sequences) starting on January 1st (i.e., 01/01–16/01, 17/01-01/02, etc.; 23 biweekly sequences over a year). Then, GPS locations were intersected with the reclassified High-Resolution Raster Layer Tree Cover Density 2012 (TCD, EEA 2012, 20 m spatial resolution), distinguishing closed (C, TCD≥50%) and open (O, TCD < 50%) habitats (De Groeve et al. 2020a). These sequences were then classified following the IM-SAM procedure, where sequences of observed habitat use were clustered together (i.e., classified or 'tagged') with sequences of simulated habitat use, reflecting specific patterns of sequential habitat use. The final data contained the following patterns of sequential habitat use: homogeneous closed (c), homogeneous open (o), day-night alternation between closed and open habitats (a) and random (u). Seasonal and latitudinal changes in day length were accounted for when classifying day-night alternation (De Groeve et al. 2020a). The final classification of sequences into these four patterns of sequential habitat use is illustrated for two representative populations in Fig. 1 (see also Appendix S1, Figure S1.2 for the final classification of all populations). From the resulting dataset, we extracted the data for six roe deer populations with a representative number of individuals (> 10 individuals): Southern France (Eurodeer database study area identifier: FR8), Switzerland (CH25), Southern Germany (DE15), Southeast Germany (DE2), and Northern Italy (IT1, IT24; see Figure S1.1, Table S1.2 for a description of each population). Because we were interested in modelling seasonal variations in day-night alternation, we removed individuals which had less than 10 biweekly habitat use sequences. Our final dataset consisted of 3900 habitat use sequences from 154 animals (95 females and 59 males, made up of 44 juveniles/yearlings and 132 adults, with 22 animals switching from fawns to adults during monitoring; Table S1.2).

Covariates linked to roe deer habitat use sequences

To test whether day–night alternation is linked to vegetation phenology, we computed the landscape level vegetation productivity profile for each biweekly period estimated by the Normalized Difference Vegetation Index (NDVI; smoothed and pre-processed as in Vuolo et al. 2012) using the following workflow. First, we defined the study area as the Minimum Convex Polygon (MCP) of all locations from all individuals within a population. For each population's MCP, we sampled 1000 random points within that area (corresponding to a survey density of 1.06 ± 0.06 points per hectare, average \pm standard deviation) and extracted the weekly NDVI values. Next, we matched each biweekly period with the corresponding averaged weekly NDVI values.

Sequential habitat use through space: landscape composition and structure hypothesis (H1)

First, we investigated the variation in the proportion of habitat use sequences across populations.



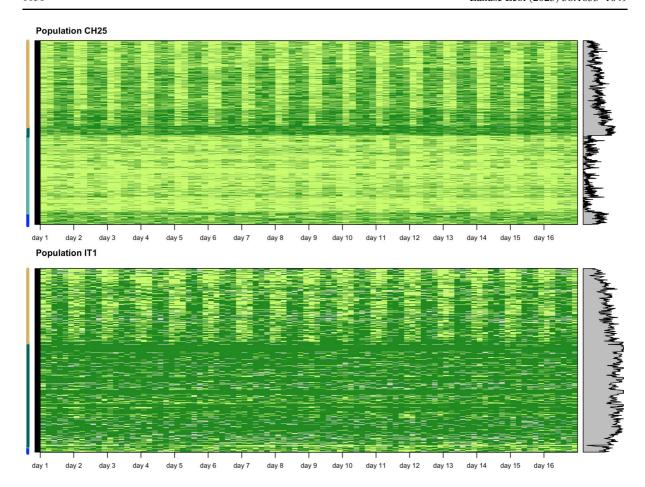


Fig. 1 The IM-SAM classification of biweekly habitat use sequences (light green, open habitat; dark green, closed habitat) in the four sequential patterns: daily alternation (color of the y-axis: light brown), homogeneous closed (dark green), homogeneous open (turquoise) and random (blue), for ani-

mals ranging in mainly open (CH25, Switzerland) and mainly closed (IT1, Northern Italy) landscapes. Aligned on the right: *proportion* of closed habitat used for each sequence. See Figure S1.2 for all populations

The input for this analysis consisted of an abundance table of patterns of sequential habitat use (day-night alternation, a; homogeneous closed, c; homogeneous open, o; random, u) per population. The results were visualized using a mosaic plot, along with a chart indicating the proportion of closed habitat and closed and open edge density (as a proxy of landscape fragmentation) for each population, a circular map extract covering the population range and the number of individuals and sequences (Fig. 2). To test the Landscape Composition and Structure Hypothesis (H1), we first verified whether the probability of alternation varied across landscapes. We expressed habitat alternation as a binomial variable where day-night alternation (a)

is 1 and all other patterns of sequential habitat use (c, o, u) are 0. We built Generalized Additive Mixed Models (GAMMs) with a binomial distribution of residuals, with day-night alternation as the response variable, the cyclic spline smooth of the biweek to account for temporal variation, and population as a fixed (ordered) factor, or as a factor-specific temporal effect (e.g., a population-specific spline of biweek; M1, see below and Table 1: H1; H2.1). We included individual identity as a random effect on the intercept. The most parsimonious model was selected based on minimization of the Akaike Information Criterion (Burnham and Anderson 2002). Second, we compared the landscape composition between populations, measured as proportion of



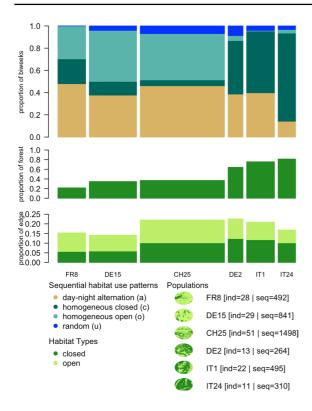


Fig. 2 Mosaic plot of the proportion of different daily sequential habitat use patterns (first panel), bar plots of the proportion of closed habitat (second panel) and the proportion of open and closed edge per hectare (third panel) in each population (codes along the x-axis of the third panel). The number of individuals (ind) and the number of sequences (seq) for each population are shown in the bottom panel. Further, a visualization of the open-closed landscape composition is presented as circles (study area codes as in main text; see also Appendix S1)

closed habitat, closed edge and open edge densities. To do that, for each population's MCP, we sampled 1000 random points within that area, buffered them with a 200 m radius, and measured these metrics. We built a Generalized Linear Model (GLM) with proportion of closed as the response variable with beta distribution of residuals, and population as a fixed (ordered) factor; and two GLMs with open edge and closed edge density, respectively, as response variables with gamma distribution of residuals, and population as a fixed (ordered) factor. We also applied the non-parametric Kruskal–Wallis

test to each variable separately, using the measures in the buffers as repetitions, grouped by population, as a further confirmation of the robustness of the analysis. The Landscape Composition and Structure Hypothesis (H1) cannot be supported if a clear link between the probability of alternation and landscape composition and structure cannot be established, for example if the probability of alternation does not vary across populations, but the composition and structure of landscape is different. The GLM analyses were performed in R 4.0.0 (2020-04-24) with the package glmmTMB (Brooks et al. 2017).

Sequential habitat use through time: Complementary Habitats Hypothesis (H2)

For this set of analyses, we used habitat alternation as a binomial variable, defined as above. We built two Generalized Additive Mixed Models (GAMMs) with a binomial distribution of residuals, with day-night alternation as the response variable, the cyclic spline smooth of the biweek to account for temporal variation, and a given predictor (Model 1, M1: populationsee also H1; Model 2, M2: age x sex) for each set of models, as a fixed (ordered) factor, or as a factor-specific temporal effect (e.g., population or sex/age classspecific spline of biweek). In all models, we included individual identity as a random effect on the intercept (see full models in Table 1: H2.1 and H2.2). The most parsimonious model was selected based on minimization of the Akaike Information Criterion (Burnham and Anderson 2002). For the population model (M1), we subsequently used the ANODEV procedure (Grosbois et al. 2008) to quantify the proportion of variation in day-night alternation that was accounted for by NDVI (see Table 1, H2.1 for the formula). For visual purposes, we also modelled the annual pattern of NDVI (see Fig. 3) using a GAMM with the exact same model structure as M1 (i.e., population-specific cyclic spline smooth of the biweek, with individual identity as a random effect on the intercept), but with the population-level NDVI value of the sequence as the response variable. All statistical analyses were performed in R 4.0.0 with the packages mgcv (Wood 2017) and visreg (Breheny and Burchett 2017).



Results

Sequential habitat use through space: landscape composition and structure hypothesis (H1)

Visually, the proportion of the four sequential habitat use patterns was not characterised by the populations. Indeed, although the homogeneous closed (c) and homogeneous open (o) sequential habitat use patterns were specific to certain populations (Fig. 2), the day–night alternation (a) was present in all populations, with approximately 40% of all habitat use sequences (38–47%) classified as such, except when

Table 2 Approximate significance of smoothing terms and fixed effects in the selected model (a. cyclic spline of biweek per population, AIC=3777.7, adj R^2 =37.1; b. cyclic spline of

closed habitats were widely prevalent (in population IT24, 14%; Fig. 2). This was statistically confirmed by the fact that the probability of alternation did not depend on population (i.e., as a fixed effect; Table 2a, Table S3.2), but only its temporal variation did (i.e., interaction between spline of biweek and population). Random sequential habitat use patterns (u) were rarely observed in any population.

In contrast, landscape composition (i.e., proportion of closed habitats) differed across populations (GLMM - ref. level: FR8, IT1: 2.13, SE 0.05, p<0.001, DE2: 1.31, SE 0.06, p<0.001, DE15: 0.15 SE 0.05, p<0.001, IT24 2.26, SE 0.06, p<0.001,

biweek per modality of the age and sex interaction term, added as a fixed factor, and the spline of the biweek, AIC=3837.9, adj R^2 =35.2)

(a)	edf	Ref df	Chi.sq	p	
s(biweek): population CH25	6.965	8	1878.5	< 0.0001	***
s(biweek): population DE15	6.288	8	2935.4	< 0.0001	***
s(biweek): population DE2	6.582	8	2182.9	< 0.0001	***
s(biweek): population FR8	6.015	8	1660.0	< 0.0001	***
s(biweek): population IT1	4.733	8	238,0	0.0499	*
s(biweek): population IT24	6.242	8	768.3	< 0.0001	***
individual	144.473	148	663.7	< 0.0001	***
	Estimate	sd	Z	P	
intercept	-1.174	1.715	-0.102	0.919	
DE15	-1.270	2.860	-0.444	0.657	
DE2	-2.012	3.833	-0.525	0.600	
FR8	-0.321	2.906	-0.111	0.912	
IT1	-1.182	3.137	-0.377	0.706	
IT24	-2.860	4.093	-0.699	0.485	
(b)	edf	Ref df	Chi.sq	p	
s(biweek)	6.753	8	2006.048	< 0.001	***
s(biweek): ordered(sex*age) juvenile female	1.115	8	23.331	0.169	
s(biweek): ordered(sex*age) adult male	3.228	8	2639.053	< 0.001	***
s(biweek): ordered(sex*age) juvenile male	0.002	8	0.001	0.513	
individual	148.501	152	732.484	< 0.001	***
	Estimate	sd	z	P	
intercept	-1.0681	1.2351	-0.865	0.387	
juvenile female	0.2464	0.3259	0.756	0.450	
male	0.3487	1.9989	0.174	0.862	
juvenile male	0.0238	2.0079	-0.012	0.991	

To better assess age and sex differences, we provide the general time-dependent model, followed by the age and sex differences from this general model. The latter model gives the same results as the M1 model in Table 1, which was used in the predictions of Fig. 4. Both models include individual identity as a random effect on the intercept to avoid pseudo-replication



CH25: 0.34 SE 0.05, p < 0.001; res dev= -10665.4; β disp par=1.11; Kruskal-Wallis test for proportion of closed habitats: chi-squared = 2213.5, df = 5, p<0.0001; also confirmed by pairwise post-hoc t tests between all pairs of populations), such that some populations were mainly ranked as 'closed' (IT24, IT1 and DE2; median proportion of closed: 0.94, 0.85, 0.74, respectively), while others as 'open' (CH25, DE15 and FR8; median proportion of closed: 0.30; 0.18; 0.13). Similarly, landscape structure (i.e., closed and open edge densities) was overall different across populations, however non-significant differences between paired populations were observed (open edge density, GLMM - ref. level: FR8, IT1: -573.8, SE 549.8, n.s., DE2: -2203.5 SE 501.1, p<0.001, DE15: 2641.0 SE 660.3, p<0.001, IT24 5881.1 SE 785.0, p<0.001, CH25: -3092.3 SE 477.6, p<0.001; res dev= -100044.3; $\sigma^2 = 2.15$; Kruskal-Wallis test = 1597.0, df = 5, p < 0.0001; pairwise post-hoc t-test n.s. for: IT24/CH25 and DE15/ FR8; closed edge density, GLMM - ref. level: FR8, IT1: -13645.4 SE 830.4, p<0.001, DE2: -14136.5 SE 825.0, p<0.001, DE15: -568.9 SE 1113.4, n.s., IT24 –11444.3 SE 860.1, p < 0.001, CH25: –11717.0 SE 855.9, p<0.001; res dev= -98804.0; $\sigma^2 = 1.77$; Kruskal–Wallis = 1021.7; df = 5; p < 0.0001; pairwise post-hoc t-test n.s. for: DE15/IT1).

Hence, our results do not support the hypothesis that day–night alternation simply mirrors landscape composition and structure, or that alternation is limited to highly heterogeneous landscapes (Table 1: P1).

Sequential habitat use through time: Complementary Habitats Hypothesis (H2)

The probability of day–night alternation varied over the year with contrasting seasonal patterns among populations, as shown by the interaction between the cyclic spline smooth of the biweek being in interaction with population retained in all the best models to explain the temporal pattern of alternation (Fig. 3 and Table 2a, AIC=3777.70, \triangle AIC=146.0 with the second best model, R^2 (adj.)=0.37; Table S2.1 for model selection results).

In all six populations, the probability of day-night alternation followed a bimodal pattern, with an increase in early spring (between late March and late May, from 6th to 9th biweek), followed by a drop in late spring (between mid-May and mid-July, from 9th to 12th biweek), and a second increase in

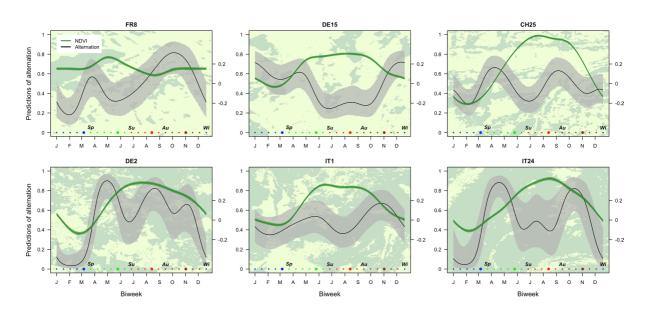


Fig. 3 Predictions for the probability of habitat alternation between open and closed habitats by roe deer in the six populations over biweekly periods of the year. The smoothed averaged annual NDVI pattern is overlaid as a second y-axis. The sampling units for both curves are biweeks (dots colored

by season; blue: winter; green: spring; red: summer; brown: autumn; a larger dot indicates every other fifth biweek; months indicated on x-axis for readability). The background of the panels represents the landscape (open habitat in light green vs. closed habitat in dark green) of the respective study area



early autumn (between mid-August and mid-November, from 18th to 20th biweek). However, while a decrease in day-night alternation between mid-January and early-March (2nd and 4th biweek) occurred in all populations, alternation was more frequent in winter (Dec. – May), before falling in summer (May - Dec.) in South-Germany (DE15: Fig. 3, top-central plot). We found that 44% of the variation in day-night alternation across the year was explained by NDVI (Table S3.1; ANODEV). In particular, the first spring peak in day-night alternation generally corresponded to the steepest positive slope of the modelled NDVI curves (in turn varying across populations: best model including the spline of the interaction between biweek and population, Table S3.2; $\Delta AIC = 7754.4$ with the second-best model) i.e., the spring vegetation green up in each study site (Fig. 3, overlaying NDVI curves). Our results, thus, support the prediction that day-night alternation is not a fixed property at the landscape level, but varies in time to track seasonal cycles of vegetation phenology, such as green up or harvesting (Table 1: H2.1, P2.1).

We also found that the seasonal pattern in the probability of day–night alternation was significantly different between adult females and males (Fig. 4, left panel and Table 2b; AIC=3837.9, Δ AIC>12.0 with all other models, R^2 (adj.)=0.35; Table S2.1). While the temporal pattern followed a similar general

pattern, adult females alternated less than adult males during the summer (Fig. 4, left panel: probability of alternation for females = 0.29 (CI: 0.20-0.42) vs. males = 0.59 (CI: 0.40-0.76) at the end of June-12th biweek). On the contrary, adult females alternated more than adult males during winter i.e., from late December to early March (probability of alternation for females = 0.49 (CI: 0.34-0.63) vs. males = 0.18(CI: 0.09–0.34) during the 3rd biweek). During other parts of the year, the confidence intervals of the predictions overlapped strongly, indicating little difference in habitat alternation between sexes. Our model also showed that the seasonal pattern in the probability of day-night alternation was not significantly different between female and male juveniles (Fig. 4, right panel; Table 2b; Table S2.1). Specifically, the temporal pattern of alternation in juveniles of both sexes followed the same trend as that of adult females. Overall, we thus found some support for the hypothesis that temporal variation in alternation between habitats is also linked to life-history constraints (Table 1: H2.2, P2.2). Finally, the two-way interaction between age and sex did not feature in the retained model as a fixed factor, indicating that the average overall amplitude in alternation across the year did not vary between factor-levels.

In all models, the 'individual' random effect (i.e., including individual identity as a random effect on the

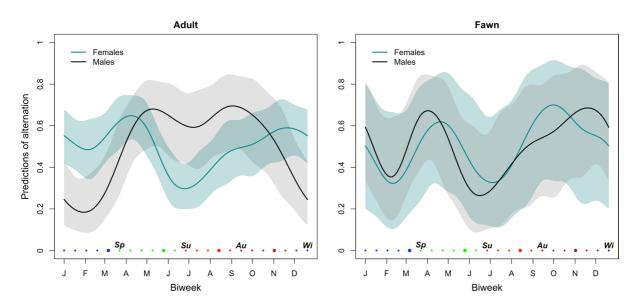


Fig. 4 Predictions for the probability of day-night habitat alternation between open and closed habitats by roe deer according to sex and age (left panel: female/male adults; right panel: female/male fawns) over biweekly periods of the year. x-axis as in Fig. 3



intercept) contributed considerably towards explaining the variance (R^2 (adj.) _{NULL model} = 0.31; see Table S2.1), indicating marked inter-individual variability in habitat alternation within a given population.

Discussion

In spatially heterogeneous environments, wild animals must access various resources with different spatial distributions and, often, asynchronous phenology. Our analysis shows that day-night alternation between open and closed habitats is a prevalent characteristic of roe deer movement tactics across a wide range of landscapes with contrasting composition and spatial arrangement (Dunning et al. 1992; H1 overall not supported). The most likely explanation of this behaviour is that animals use day-night alternation to access food and cover in these resource composites (Padié et al. 2015; Bonnot et al. 2018). The observed seasonal variation in day-night alternation within a given landscape supports this interpretation. Roe deer likely exploit the diversity of resources offered by those habitats at different times of the year, and according to their needs (Mandelik et al. 2012). Our results indirectly support the Complementary Habitats Hypothesis (H2) by showing marked cycles of day-night alternation over the seasons (H2.1), with clear differences between the adult sexes (H2.2).

Understanding the complexity of animal resource requirements and consequent habitat use is important as it affects a range of ecosystem processes. The frequent alternation between habitats documented here likely affects transportation of seeds and nutrients between cultivated and more natural habitats (Abbas et al. 2012; Earl and Zollner 2017 for an example on roe deer), as well as spatial dynamics of parasites, including vectors of vector-borne zoonotic pathogens (Carpi et al. 2008; Mysterud et al. 2017; Chastagner et al. 2017). Further, such habitat alternation may influence human-wildlife interactions relevant for management, from harvesting efficiency and forest damage, to road-crossing and risk of deer-vehicle collisions (Hothorn et al. 2015; Passoni et al. 2021). Indeed, in highly anthropogenic European landscapes, the availability of essential resources for free-ranging large herbivores – food and cover – vary both naturally (i.e., due to phenological cycles of vegetation, Pettorelli et al. 2006), and as a consequence of human activities (e.g., agriculture and forest management practices; Lande et al. 2014). In this context, large herbivores must continually adjust their use of habitat to these changes, trading off access to resources and protection from predators and human disturbance (Godvik et al. 2009; Gehr et al. 2017). Several studies have shown that ungulates in temperate environments modulate habitat selection at different spatial (e.g., Boyce et al. 2003, DeCesare et al. 2014) and temporal scales, especially diel and seasonal scales (Dupke et al. 2017; Roberts et al. 2017; Martin et al. 2018). Yet, comparisons across contrasted environmental contexts are rare, limiting the possibility for testing hypotheses on the behavioural responses to landscape-level heterogeneity. In this work, we were able to test two alternative hypotheses on diel habitat alternation by comparing the occurrence of this behaviour spatially (across landscapes) and temporally (across seasons). According to our results, the order in which habitats were used varied over the year and across life history stages, likely in relation to different resource needs and constraints (De Groeve et al. 2020a).

Temporal variation in alternation between open and closed habitats is likely due to a complementary functional use of habitats that occur within the home range (Dunning et al. 1992; Mandelik et al. 2012; Couriot et al. 2018). In our study, individuals in most populations alternated between open and closed habitats more frequently in spring, possibly due to earlier green-up in open habitats, with fresh high-quality herbaceous vegetation (Abbas et al. 2011; Dupke et al. 2017), and in the fall, perhaps due to the availability of plants with delayed leaf loss or crop stubble in open habitats. Indeed, we found that about half of the temporal variation in the probability of alternation between open and closed habitats was explained by variation in the population-level NDVI value (Fig. 3). A recent large-scale study on several boreal ungulate species showed that roe deer tended not to move across the landscape to 'surf' the green wave, instead, they maximized the 'greenness' quality of their ranges (Aikens et al. 2020). Alternating between habitats could be a tactic to achieve such maximization locally, accessing complementary resources in different habitat types (see also Peters et al. 2017).

In winter, individuals in study areas with substantial forest cover (mainly IT24, DE2; Fig. 3) alternated less, and showed, instead, a consistent and more homogeneous use of closed habitats at a time when



forest habitat provides thermal protection, shallower snow (Mysterud et al. 1997; Mysterud and Østbye 2006; Ratikainen et al. 2007; Ossi et al. 2015), and potentially higher food availability, either more abundant vegetation forage or supplementary food provided by hunters (Ewald et al. 2014; Ossi et al. 2017), compared to open habitats. Interestingly, the population in the agricultural landscape of Southern Germany (DE15; Fig. 3) exhibited the opposite pattern to all others, with more pronounced alternation in winter, followed by a consistent and homogeneous use of open habitats in summer. This behaviour could be due to cover-food complementation: roe deer may access open areas at night in winter to consume winter grain (no cover but valuable food resource), while using open habitat both as a food and cover source in summer, when crops are abundant in the fields and can also provide hiding cover (Bonnot et al. 2013). This pattern was not observed in Southern France (FR8), a landscape also consisting of patches of forest within an agricultural matrix. This could be due to different agricultural practices and levels of disturbance, but also because of the use by deer of small cover features in open landscapes such as tree patches and hedgerows that are not defined as forest by the forest cover layer (TCD; https://land.copernicus.eu/user-corner/ technical-library/hrl-forest). In this paper, we used a high resolution (20 m), but static and simplified, classification of open and cover habitats. However, habitat alternation may also occur between different habitat classes (such as pastures, agricultural fields), or between forest units with different forest cover thresholds (in very dense landscapes). This suggests that roe deer compensate their need for cover within a given landscape with different types of 'functional cover' (Mysterud and Østbye 1999).

To better evaluate these hypotheses, future studies should look into fine-scale variation in alternation behaviour (see Couriot et al. 2018), while explicitly accounting for the spatio-temporal availability of anthropogenic resources (Ossi et al. 2017; Ranc et al. 2020) and their revisitation patterns (Ranc et al. 2021, 2022). As temporally dynamic remote sensing products indexing the composition and structure of habitats become increasingly available (Pettorelli et al. 2014; Neumann et al. 2015; Oeser et al. 2020), alternation between habitats could be more mechanistically linked to the resources they offer, revealing their functional role at different spatio-temporal scales

(Godvik et al. 2009; Mandelik et al. 2012; Couriot et al. 2018). For instance, identification of cover vs. non-cover could be improved by quantifying habitat visibility explicitly through LiDAR surveys (Zong et al. 2022).

Among-individual variation within population also seems to be a strong driver of alternation patterns that could be linked to intrinsic individual characteristics like age and sex, but also personality traits (or behavioural types) (Bonnot et al. 2015). We found a link between the temporal pattern of alternation and the sex of individual adult roe deer, with a clear contrast in the degree of day-night alternation between open and closed habitats during summer (more alternation in males) and during the winter (more alternation in females). Mammals have a timing and intensity of resource allocation to reproduction that differs by species, and sex (Williams et al. 2017). For example, the separation of sexes outside of the mating season, termed sexual segregation, is a wide-spread phenomenon among ungulates. Segregation in diet and habitat increase with higher sexual body size dimorphism, due to that body size markedly affect digestion and dietary requirements of ruminants (Mysterud 2000). Here we suggest an alternate form of adaptation to sex-specific needs, namely the diel order in the use of cover and open-habitat resources, that may not emerge as spatial separation. Despite roe deer being one of the few ungulates with a low degree of sexual size dimorphism, there are marked sex-specific differences in behaviour in spring-summer. Males are territorial from March until the rut in July-August (Sempéré et al. 1998), while females give birth in May or early June, allocating heavily to late gestation and early lactation during summer. Alternation between open and closed habitats was twice as high in males than females during the birth season and the period of intensive maternal care. Movement rate has also been shown to decrease during this period (Malagnino et al. 2021), possibly because of spatial constraints imposed by suckling newborn fawns. In contrast, males maintained a higher degree of habitat alternation throughout the summer, likely linked to territory patrolling and defence (Linnell and Andersen 1998; Malagnino et al. 2021). The fact that these sex-specific patterns were observed in adults, but not fawns, highlights how different habitat use of the sexes can arise from sex-specific schedules of allocation to reproduction. Sex-specific habitat alternation



is inversed during winter, such that females alternate around three times more than males between December and March. This marked effect, and particularly the switch compared to the summer pattern might be related to a difference in the perception of risk between males and females linked to hunting practices (Benhaiem et al. 2008). The selective hunting pressure on male roe deer is suddenly reduced after they drop their antlers in November, to become higher for females, instead. This hypothesis should be tested in future research.

The survival and reproductive performance of large herbivores depends strongly on the use of, or, as we suggest here, alternation, between habitats that are rich enough to ensure the necessary energy intake but are also safe enough to provide protection against predators (Gaillard et al. 2000). Daily habitat use in large herbivores, in particular, has been linked to circadian activity cycles (Pagon et al. 2013), to the food-cover trade-off (van Beest et al. 2013), including thermal cover (Mysterud and Østbye 1999), and to rumination cycles, where the use of cover is higher during rumination than during feeding bouts (Cederlund 1981). In this study, we showed how investigating daily alternation between habitat types may provide insights into the complementation in resource needs at different spatio-temporal scales and in relation to life-history constraints.

Acknowledgments This paper was conceived and written within the EUROMAMMALS/EURODEER collaborative project (paper no. 017 of the EURODEER series; https://www.eurodeer.org). The co-authors are grateful to all members for their support to the initiative. We thank all the field assistants that contributed to the collection of the data in the field. The EUROMAMMALS spatial database is hosted by Fondazione Edmund Mach. We are grateful to the Copernicus project for the use of free data (European Union, EEA - European Environment Agency). Here we confirm that all conditions are met for free, full and open access to this data set, established by the Copernicus data and information policy Regulation (EU) No 1159/ 2013 of 12 July 2013.

Author contributions JDG conducted the research and conceived the study idea and the study design together with FC and NVdW. NM, NCB, AJMH, BG, MH, MK, and FC provided the datasets. The progress of the study was discussed in the context of Eurodeer meetings and working groups with all co-authors. JDG, FC, NR, NM conducted the data analyses. The first draft of the manuscript was written by JDG and FC and critically commented and reviewed by all co-authors. All authors read and approved the final manuscript.

Funding Funding was provided by Bijzonder Onderzoeksfonds UGent (Grand No. 01sf2313), Fonds Wetenschappelijk Onderzoek (Grand No. V417616N) and FIRST PhD School. JDG was supported by Fondazione Edmund Mach-FIRST PhD School, Special Research Fund (BOF; Grant No. 01sf2313) of Ghent University and Fund for Scientific Research Flanders Belgium (Grant No. G.0189.12N). Research Foundation—Flanders (FWO), grant number V417616N supported JDG as visiting student at Harvard University. FC contributed to this work partly under the Sarah and Daniel Hrdy Fellowship 2015-2016 and IRD Fellowship 2021-2022 at Fondation IMéRA, Institute for Advanced Studies at Aix-Marseille Université. The GPS data collection of the Fondazione Edmund Mach was supported by the Autonomous Province of Trento under grant number 3479 to FC (BECOCERWI-Behavioral Ecology of Cervids in Relation to Wildlife Infections), and by the help of the Wildlife and Forest Service of the Autonomous Province of Trento and the Hunting Association of Trento Province (ACT). The GPS data collection of the CEFS-INRAE was supported by the "Move-It" ANR grant ANR-16-CE02-0010-02. The GPS data collection of SW-Germany was funded by the federal state of Baden-Wuerttemberg. BG was supported by the Federal Office for the Environment.

Data availability Unfiltered classified sequences are available on Zenodo at https://doi.org/10.5281/zenodo.12542
30. Additional associated variables (sex, age, NDVI) were retrieved from the EUROMAMMALS spatial database hosted by the Fondazione Edmund Mach (https://euromammals.org) and can be accessed upon login. The subset of the data and scripts used in the current analyses will be made available on Zenodo upon acceptance.

Declarations

Ethics Approval Roe deer captures and collaring were compliant to national and international welfare regulations, and approved as follows. SE-Germany (DE2): The research program in the Bavarian Forest is managed by the Administration of the Bavarian Forest National Park. Game captures were conducted in accordance with European and German animal welfare laws. The experiment was designed to minimize animal stress and handling time, and to ensure animal welfare, as defined in the guidelines for the ethical use of animals in research. Animal captures and experimental procedures were approved by the Ethics Committee of the Government of Upper Bavaria and fulfils their ethical requirements for research on wild animals (Reference number 55.2-1-54-2531-82-10); N-Italy (IT1, IT24): animal handling practice, such as captures and collar marking, complied with the Italian laws on animal welfare and has been approved by the Wildlife Committee of the Autonomous Province of Trento, 09/2004S; Switzerland (CH25): The animal capture and handling protocols were authorized by the cantonal veterinary and animal welfare services with permit number BE75/11; SW-France (FR8): prefectural order from the Toulouse Administrative Authority to capture and monitor wild roe deer and agreement no. A31113001 approved by the Departmental Authority of Population Protection; SW-Germany (DE15): The animal capture and handling protocols were authorized by the animal welfare and hunting administra-



tion of the federal state of Baden-Wuerttemberg, Germany (RP Freiburg; G-09/53).

Conflict of interest The authors declare no competing interests.

Open Access This article is licensed under a Creative Commons Attribution 4.0 International License, which permits use, sharing, adaptation, distribution and reproduction in any medium or format, as long as you give appropriate credit to the original author(s) and the source, provide a link to the Creative Commons licence, and indicate if changes were made. The images or other third party material in this article are included in the article's Creative Commons licence, unless indicated otherwise in a credit line to the material. If material is not included in the article's Creative Commons licence and your intended use is not permitted by statutory regulation or exceeds the permitted use, you will need to obtain permission directly from the copyright holder. To view a copy of this licence, visit http://creativecommons.org/licenses/by/4.0/.

References

- Abbas F, Morellet N, Hewison AM, Merlet J, Cargnelutti B, Lourtet B, Angihault JM, Daufresne T, Aulagnier S, Verheyden H (2011) Landscape fragmentation generates spatial variation of diet composition and quality in a generalist herbivore. Oecologia 167:401–411
- Abbas F, Merlet J, Morellet N, Verheyden H, Hewison AJM, Cargnelutti B, Angibault J-M, Picot D, Rames J-L, Lourtet B, Aulagnier S, Daufresne T (2012) Roe deer may markedly alter forest nitrogen and phosphorus budgets across Europe. Oikos 121:1271–1278
- Aikens EO, Mysterud A, Merkle JA, Cagnacci F, Rivrud IM, Hebblewhite M, Hurley MA, Peters W, Bergen S, De Groeve J, Dwinnell SPH, Gehr B, Heurich M, Hewison AJM, Jarnemo A, Kjellander P, Kröschel M, Licoppe A, Linnell JDC, Merrill EH, Middleton AD, Morellet N, Neufeld L, Ortega AC, Parker KL, Pedrotti L, Proffitt KM, Saïd S, Sawyer H, Scurlock BM, Signer J, Stent P, Šustr P, Szkorupa T, Monteith KL, Kauffman MJ (2020) Wave-like patterns of plant phenology determine ungulate movement tactics. Curr Biol 30:3444–3449
- Andersen R, Duncan P, Linnell JD (eds) (1998) The European roe deer: the biology of success, 376. Scandinavian university press, Oslo
- Andersen R, Gaillard JM, Linnell JD, Duncan P (2000) Factors affecting maternal care in an income breeder, the European roe deer. J Anim Ecol 69:672–682
- Apollonio M, Andersen R, Putman R (eds) (2010) European ungulates and their management in the 21st century. Cambridge University Press, Cambridge
- Benhaiem S, Delon M, Lourtet B, Cargnelutti B, Aulagnier S, Hewison AJM, Morellet N, Verheyden H (2008) Hunting increases vigilance levels in roe deer and modifies feeding site selection. Anim Behav 76:611–618

- Berryman AA, Hawkins BA (2006) The refuge as an integrating concept in ecology and evolution. Oikos 115:192–196 (ISI:000240998300020)
- Bjørneraas K, Solberg EJ, Herfindal I, Moorter BV, Rolandsen CM, Tremblay JP, Skarpe C, Sæther BE, Eriksen R, Astrup R (2011) Moose *Alces alces* habitat use at multiple temporal scales in a human-altered landscape. Wildl Biology 17:44–54
- Bongi P, Ciuti S, Grignolio S, Del Frate M, Simi S, Gandelli D, Apollonio M (2008) Anti-predator behaviour, space use and habitat selection in female roe deer during the fawning season in a wolf area. J Zool 276:242–251
- Bonnot N, Morellet N, Verheyden H, Cargnelutti B, Lourtet B, Klein F, Hewison AJM (2013) Habitat use under predation risk: hunting, roads and human dwellings influence the spatial behaviour of roe deer. Eur J Wildl Res 59:185–193
- Bonnot N, Verheyden H, Blanchard P, Cote J, Debeffe L, Cargnelutti B, Klein F, Hewison AJM, Morellet N (2015) Interindividual variability in habitat use: evidence for a risk management syndrome in roe deer? Behav Ecol 26:105–114
- Bonnot NC, Goulard M, Hewison AJM, Cargnelutti B, Lourtet B, Chaval Y, Morellet N (2018) Boldness-mediated habitat use tactics and reproductive success in a wild large herbivore. Anim Behav 145:107–115
- Bonnot NC, Couriot O, Berger A, Cagnacci F, Ciuti S, De Groeve JE, Gehr B, Heurich M, Kjellander P, Kroeschel M, Morellet N, Sonnichsen L, Hewison AJM (2020) Fear of the dark? Contrasting impacts of humans versus lynx on diel activity of roe deer across Europe. J Anim Ecol 89:132–145
- Boyce MS, Mao JS, Merrill EH, Fortin D, Turner MG, Fryxell J, Turchin P (2003) Scale and heterogeneity in habitat selection by elk in Yellowstone National Park. Ecoscience 10:421–431
- Breheny P, Burchett W (2017) Visualization of regression models using visreg. R J 9:56–71
- Brooks ME, Kristensen K, van Benthem KJ, Magnusson A, Berg CW, Nielsen A, Skaug HJ, Maechler M, Bolker BM (2017) glmmTMB balances speed and flexibility among packages for zero-inflated generalized Linear mixed modeling. R J 9(2):378–400
- Burnham KP, Anderson DR (2002) Model selection and multi-model inference. A practical information-theoretic approach, 2nd edn. Springer, New York
- Carpi G, Cagnacci F, Neteler M, Rizzoli A (2008) Tick infestation on roe deer in relation to geographic and remotely sensed climatic variables in a tick-borne encephalitis endemic area. Epidemiol Infect 136(10):1416–1424
- Cederlund G (1981) Daily and seasonal activity pattern of roe deer in a boreal habitat [*Capreolus capreolus*, Sweden]. Swed Wildl Res 11:315–353
- Chastagner A, Pion A, Verheyden H, Lourtet B, Cargnelutti B, Picot D, Poux V, Bard É, Plantard O, McCoy KD, Leblond A (2017) Host specificity, pathogen exposure, and superinfections impact the distribution of Anaplasma phagocytophilum genotypes in ticks, roe deer, and livestock in a fragmented agricultural landscape. Infect Genet Evolut 55:31–44



- Couriot O, Hewison AJM, Saïd S, Cagnacci F, Chamaillé-Jammes S, Linnell JDC, Mysterud A, Peters W, Urbano F, Heurich M, Kjellander P, Nicoloso S, Berger A, Sustr P, Kroeschel M, Soennichsen L, Sandfort R, Gehr B, Morellet N (2018) Truly sedentary? The multi-range tactic as a response to resource heterogeneity and unpredictability in a large herbivore. Oecologia. 187:47–60
- De Groeve J, Van de Weghe N, Ranc N, Neutens T, Ometto L, Rota-Stabelli O, Cagnacci F (2016) Extracting spatio-temporal patterns in animal trajectories: an ecological application of sequence analysis methods. Methods Ecol Evol 7:369–379
- De Groeve J, Cagnacci F, Ranc N, Bonnot NC, Gehr B, Heurich M, Hewison AJM, Kroeschel M, Linnell JD, Morellet N, Mysterud A, Sandfort R, Van de Weghe N (2020a) Individual movement-sequence analysis method (IM-SAM): characterizing spatio-temporal patterns of animal habitat use across landscapes. Int J Geogr Inf Sci 34:1530–1551
- De Groeve J, Cagnacci F, Ranc N, Bonnot NC, Gehr B, Heurich M, Hewison AJM, Kroeschel M, Linnell JD, Morellet N, Mysterud A, Sandfort R, Van de Weghe N (2020b) Data from: Individual movement-sequence analysis method (IM-SAM): characterizing spatio-temporal patterns of animal habitat use across landscapes. Zenodo. https://doi.org/10.5281/zenodo.1254230
- DeCesare NJ, Hebblewhite M, Bradley M, Hervieux D, Neufeld L, Musiani M (2014) Linking habitat selection and predation risk to spatial variation in survival. J Anim Ecol 83:343–352
- Dunning JB, Danielson BJ, Pulliam HR (1992) Ecological processes that affect populations in complex landscapes. Oikos 65:169–175
- Dupke C, Bonenfant C, Reineking B, Hable R, Zeppenfeld T, Ewald M, Heurich M (2017) Habitat selection by a large herbivore at multiple spatial and temporal scales is primarily governed by food resources. Ecography 40:1014–1027
- Earl JE, Zollner PA (2017) Advancing research on animaltransported subsidies by integrating animal movement and ecosystem modelling. J Anim Ecol 86(5):987–997
- Ewald M, Dupke C, Heurich M, Müller J, Reineking B (2014) LiDAR remote sensing of forest structure and GPS telemetry data provide insights on winter habitat selection of European roe deer. Forests 5:1374–1390
- Gaillard JM, Festa-Bianchet M, Yoccoz NG, Loison A, Toigo C (2000) Temporal variation in fitness components and population dynamics of large herbivores. Annu Rev Ecol Syst 31:367–393
- Gaillard JM, Hebblewhite M, Loison A, Fuller M, Powell R, Basille M, Van Moorter B (2010) Habitat–performance relationships: finding the right metric at a given spatial scale. Philos Trans Royal Soc B 365:2255–2265
- Gehr B, Hofer EJ, Muff S, Ryser A, Vimercati E, Vogt K, Keller LF (2017) A landscape of coexistence for a large predator in a human dominated landscape. Oikos 126:1389–1399
- Godvik IMR, Loe LE, Vik JO, Veiberg V, Langvatn R, Mysterud A (2009) Temporal scales, trade-offs, and functional responses in red deer habitat selection. Ecology 90:699–710

- Grosbois V, Gimenez O, Gaillard JM, Pradel R, Barbraud C, Clobert J, Møller AP, Weimerskirch H (2008) Assessing the impact of climate variation on survival in vertebrate populations. Biol Rev 83:357–399
- Hebblewhite M, Merrill EH (2009) Tradeoffs between predation risk and forage differ between migrant strategies in a migratory ungulate. Ecology 90:3445–3454
- Hewison AJM, Vincent JP, Reby D (1998) Social organisation of European roe deer. In: Andersen R, Duncan P, Linnell (eds) JDC eds the European roe deer: the biology of success. Scandinavian University Press, Oslo, pp 189–219
- Hewison AJM, Morellet N, Verheyden H, Daufresne T, Angibault JM, Cargnelutti B, Merlet J, Picot D, Rames JL, Joachim J, Lourtet B, Serrano E, Bideau E, Cebe N (2009) Landscape fragmentation influences winter body mass of roe deer. Ecography 32:1062–1070
- Hothorn T, Müller J, Held L, Möst L, Mysterud A (2015) Temporal patterns of deer-vehicle collisions consistent with deer activity pattern and density increase but not general accident risk. Accid Anal Prev 81:143–152
- Johansson A (1996) Territory establishment and antler cycle in male roe deer. Ethology 102:549–559
- Krop-Benesch A, Berger A, Hofer H, Heurich M (2013) Long-term measurement of roe deer (*Capreolus capreolus*) (Mammalia: Cervidae) activity using two-axis accelerometers in GPS-collars. Italian J Zool 80:69–81
- Lande US, Loe LE, Skjærli OJ, Meisingset EL, Mysterud A (2014) The effect of agricultural land use practice on habitat selection of red deer. Eur J Wildl Res 60:69–76
- Linnell JD, Andersen R (1998) Territorial fidelity and tenure in roe deer bucks. Acta Theriol 43:67–75
- Linnell JD, Cretois B, Nilsen EB, Rolandsen CM, Solberg EJ, Veiberg V, Kaczensky P, Van Moorter B, Panzacchi M, Rauset GR, Kaltenborn B (2020) The challenges and opportunities of coexisting with wild ungulates in the human-dominated landscapes of Europe's Anthropocene. Biol Conserv 244:108500
- Lone K, Loe LE, Gobakken T, Linnell JD, Odden J, Remmen J, Mysterud A (2014) Living and dying in a multi-predator landscape of fear: roe deer are squeezed by contrasting pattern of predation risk imposed by lynx and humans. Oikos 123:641–651
- Malagnino A, Marchand P, Garel M, Cargnelutti B, Itty C, Chaval Y, Hewison AJM, Loison A, Morellet N (2021) Do reproductive constraints or experience drive agedependent space use in two large herbivores? Anim Behav 172:121–133
- Mancinelli S, Peters W, Boitani L, Hebblewhite M, Cagnacci F (2015) Roe deer summer habitat selection at multiple spatio-temporal scales in an Alpine environment. Hystrix the Ital J Mammal 26:132–140
- Mandelik Y, Winfree R, Neeson T, Kremen C (2012) Complementary habitat use by wild bees in agro-natural landscapes. Ecol Appl 22:1535–1546
- Martin J, Vourc'h G, Bonnot NC, Cargnelutti B, Chaval Y, Lourtet B, Goulard M, Hoch T, Plantard O, Hewison AJM, Morellet N (2018) Temporal shifts in landscape connectivity for an ecosystem engineer, the roe deer, across a multiple-use landscape. Landscape Ecol 33:937–954



- Morellet N, Bonenfant C, Börger L, Ossi F, Cagnacci F, Heurich M, Kjellander P, Linnell JDC, Nicoloso S, Sustr P, Urbano F, Mysterud A (2013) Seasonality, weather and climate affect home range size in roe deer across a wide latitudinal gradient within Europe. J Anim Ecol 82:1326–1339
- Mysterud A (2000) The relationship between ecological segregation and sexual body-size dimorphism in large herbivores. Oecologia 124:40–54
- Mysterud A, Østbye E (1995) Bed-site selection by European roe deer (*Capreolus* capreolus) in southern Norway during winter. Can J Zool 73:924–932
- Mysterud A, Østbye E (1999) Cover as a habitat element for temperate ungulates: effects on habitat selection and demography. Wildl Soc Bull 27:385–394
- Mysterud A, Østbye E (2006) Effect of climate and density on individual and population growth of roe deer *Capre-olus capreolus* at northern latitudes: the Lier valley. Nor Wildl biology 12:321–329
- Mysterud A, Bjørnsen BH, Østbye E (1997) Effects of snow depth on food and habitat selection by roe deer *Capreolus capreolus* along an altitudinal gradient in south-central. Wildl Biology 3:27–33
- Mysterud A, Jore S, Østerås O, Viljugrein H (2017) Emergence of tick-borne diseases at northern latitudes in Europe: a comparative approach. Sci Rep 7:1–12
- Neumann W, Martinuzzi S, Estes AB, Pidgeon AM, Dettki H, Ericsson G, Radeloff VC (2015) Opportunities for the application of advanced remotely-sensed data in ecological studies of terrestrial animal movement. Mov Ecol 3:8
- Oeser J, Heurich M, Senf C, Pflugmacher D, Belotti E, Kuemmerle T (2020) Habitat metrics based on multi-temporal landsat imagery for mapping large mammal habitat. Remote Sens Ecol Conserv 6:52–69
- Ossi F, Gaillard JM, Hebblewhite M, Cagnacci F (2015) Snow sinking depth and forest canopy drive winter resource selection more than supplemental feeding in an Alpine population of roe deer. Eur J Wildl Res 61:111–124
- Ossi F, Gaillard JM, Hebblewhite M, Morellet N, Ranc N, Sandfort R, Kroeschel M, Kjellander P, Mysterud A, Linnell JDC, Heurich M, Soennichsen L, Sustr P, Berger A, Rocca M, Urbano F, Cagnacci F (2017) Plastic response by a small cervid to supplemental feeding in winter across a wide environmental gradient. Ecosphere 8:e01629
- Padié S, Morellet N, Hewison AJM, Martin JL, Bonnot N, Cargnelutti B, Chamaillé-Jammes S (2015) Roe deer at risk: teasing apart habitat selection and landscape constraints in risk exposure at multiple scales. Oikos 124:1536–1546
- Pagon N, Grignolio S, Pipia A, Bongi P, Bertolucci C, Apollonio M (2013) Seasonal variation of activity patterns in roe deer in a temperate forested area. Chronobiol Int 30:772–785
- Passoni G, Coulson T, Ranc N, Corradini A, Hewison AJ, Ciuti S, Gehr B, Heurich M, Brieger F, Sandfort R, Balkenhol N, Cagnacci F (2021) Roads constrain movement across behavioural processes in a partially migratory ungulate. Mov Ecol 9:1–12
- Peters W, Hebblewhite M, Mysterud A, Spitz D, Focardi S, Urbano F, Morellet N, Heurich M, Kjellander P, Linnell

- JDC, Cagnacci F (2017) Migration in geographic and ecological space by a large herbivore. Ecol Monogr 87:297–320
- Peters W, Hebblewhite M, Mysterud A, Eacker D, Hewison AJM, Linnell JD, Focardi S, Urbano F, De Groeve J, Gehr B, Heurich M, Jarnemo A, Kjellander P, Kröschel M, Morellet N, Pedrotti L, Reinecke H, Sandfort R, Sönnichsen L, Sunde P, Cagnacci F (2019) Large herbivore migration plasticity along environmental gradients in Europe: life-history traits modulate forage effects. Oikos 128:416–429
- Pettorelli N, Gaillard JM, Mysterud A, Duncan P, Chr Stenseth N, Delorme D, Van Laere G, Toïgo C, Klein F (2006) Using a proxy of plant productivity (NDVI) to find key periods for animal performance: the case of roe deer. Oikos 112:565–572
- Pettorelli N, Safi K, Turner W (2014) Satellite remote sensing, biodiversity research and conservation of the future. Philos Trans Royal Soc B 369:20130190
- Ranc N, Moorcroft PR, Hansen KW, Ossi F, Sforna T, Ferraro E, Brugnoli A, Cagnacci F (2020) Preference and familiarity mediate spatial responses of a large herbivore to experimental manipulation of resource availability. Sci Rep 1:11946
- Ranc N, Moorcroft PR, Ossi F, Cagnacci F (2021) Experimental evidence of memory-based foraging decisions in a large wild mammal. Proc Natl Acad Sci 118:e2014856118
- Ranc N, Cagnacci F, Moorcroft PR (2022) Memory drives the formation of animal home ranges: evidence from a reintroduction. Ecol Lett 25:716–728
- Ratikainen II, Panzacchi M, Mysterud A, Odden J, Linnell JDC, Andersen R (2007) Use of winter habitat by roe deer at a northern latitude where eurasian lynx are present. J Zool 273:192–199
- Roberts CP, Cain IIIJW, Cox RD (2017) Identifying ecologically relevant scales of habitat selection: diel habitat selection in elk. Ecosphere 8:e02013
- Salvatori M, De Groeve J, van Loon E, De Baets B, Morellet N, Focardi S, Bonnot NC, Gehr B, Griggio M, Heurich M, Kroeschel M, Licoppe A, Moorcroft P, Pedrotti L, Signer J, Van de Weghe N, Cagnacci F (2022) Day versus night use of forest by red and roe deer as determined by Corine land cover and Copernicus Tree Cover Density: assessing use of geographic layers in movement ecology. Landscape Ecol 37:1453–1468
- Sempéré AJ, Mauget R, Mauget C (1998) Reproductive physiology of roe deer. In: Andersen R, Duncan P, Linnell JDC (eds) The European roe deer: the biology of success. Scandinavian University Press, Oslo, pp 161–188
- Urbano F, Cagnacci F, Initiative Euromammals Collaborative (2021) Data management and sharing for collaborative science: lessons learnt from the euromammals initiative, 9 edn. Front Ecol Evol. https://doi.org/10.3389/fevo.2021. 727023
- Van Beest FM, Vander Wal E, Stronen AV, Paquet PC, Brook RK (2013) Temporal variation in site fidelity: scale-dependent effects of forage abundance and predation risk in a non-migratory large herbivore. Oecologia 173:409–420
- Vuolo F, Mattiuzz M, Klisch A, Atzberger C (2012) Data service platform for MODIS NDVI time series



- pre-processing at BOKU Vienna: current status and future perspectives. Earth Resour Environ Remote Sens/GIS Appl III 8538:83–98
- Williams CT, Klaassen M, Barnes BM, Buck CL, Arnold W, Giroud S, Ruf T (2017) Seasonal reproductive tactics: annual timing and the capital-to-income breeder continuum. Philos Trans Royal Soc B 372(1734):20160250
- Wood SN (2017) Generalized Additive Models: An Introduction with R, 2nd edn. Chapman and Hall/CRC Press, Boca Raton
- Zong X, Wang T, Skidmore AK, Heurich M (2022) LiDAR reveals a preference for intermediate visibility by a forest-dwelling ungulate species. J Animal Ecol. https://doi.org/10.1111/1365-2656.13847

Publisher's Note Springer Nature remains neutral with regard to jurisdictional claims in published maps and institutional affiliations.

